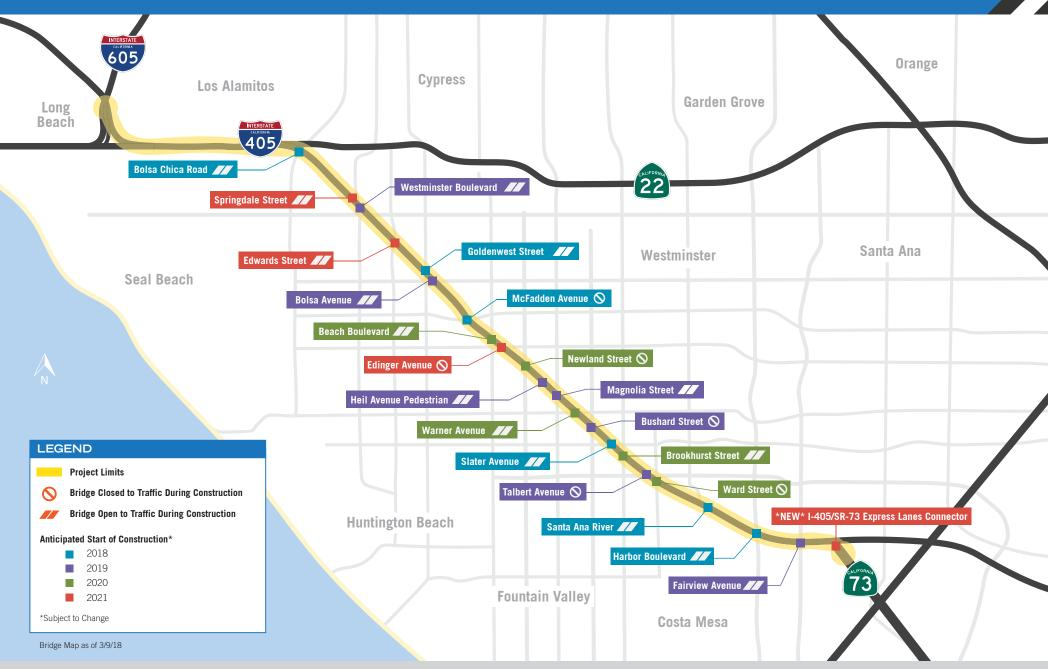
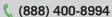


Bridge Construction Map



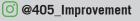
For more information, please contact the 405 Community Outreach Team:



















Bridge Replacement Fast Facts

BRIDGE REPLACEMENTS							
	ţ.	خ		<u> </u>			
	Construction	No. o	Lanes	Sidewalks		Bike Lanes	
	Start Date*	Current	Future	Current	Future	Current	Future
Fairview Road	2019	10	10	NB/SB	NB/SB	NB/SB	NB/SB
Ward Street	2020	2	4	SB	NB/SB	NB/SB	NB/SB
Talbert Avenue	2019	4	6	NB/SB	NB/SB	None	NB/SB
Brookhurst Street	2020	8	8	NB/SB	NB/SB	None	NB/SB
Slater Avenue	2018	4	4	NB/SB	NB/SB	NB/SB	NB/SB
Bushard Street	2019	4	4	NB/SB	NB/SB	NB/SB	NB/SB
Warner Avenue	2020	8	8	EB	EB/WB	EB/WB	EB/WB
Magnolia Street	2019	4	6	SB	NB/SB	None	NB/SB
Heil Avenue Pedestrian	2019						
Newland Street	2020	2	4	SB	NB/SB	None	NB/SB
Edinger Avenue	2021	4	4	EB	EB/WB	None	EB/WB
McFadden Avenue	2018	2	4	WB	EB/WB	None	EB/WB
Bolsa Avenue	2019	5	7	EB	EB/WB	None	EB/WB
Goldenwest Street	2018	5	8	NB	NB/SB	None	NB/SB
Edwards Street	2021	4	4	NB/SB	NB/SB	NB/SB	NB/SB
Westminster Boulevard	2019	6	6	EB	EB/WB	None	EB/WB
Springdale Street	2021	4	4	NB	NB/SB	None	NB/SB
Bolsa Chica Road	2018	4	8	NB	NB	None	NB/SB

LEGEND: (NB) Northbound (SB) Southbound (EB) Eastbound (WB) Westbound (None) No Planned Improvements *Subject to Change





